

GEORGE F. YOUNG, DATED 05/15/03

CITY OF PALMETTO SIGNATURE BLOCK								
DRC MEMBER	ОК	SIGNATURE	DATE					
DIRECTOR OF PUBLIC WORKS		flenk Jusing	1-18-11					
SUPERINTENDENT OF PUBLIC WORKS		Mean Cens	1-19-11					
CITY PLANNER	1	Xoanaire Min	1/18/11					
FIRE MARSHALL	X	a Ces	1/18/11					
CITY ENGINEER	×	Mely //mly	1-18-11					
DRC COORDINATOR	19/	Yearane Jan	1-18-11					

PROFESSIONAL ENGINEER

SANGENE 1 OF 1

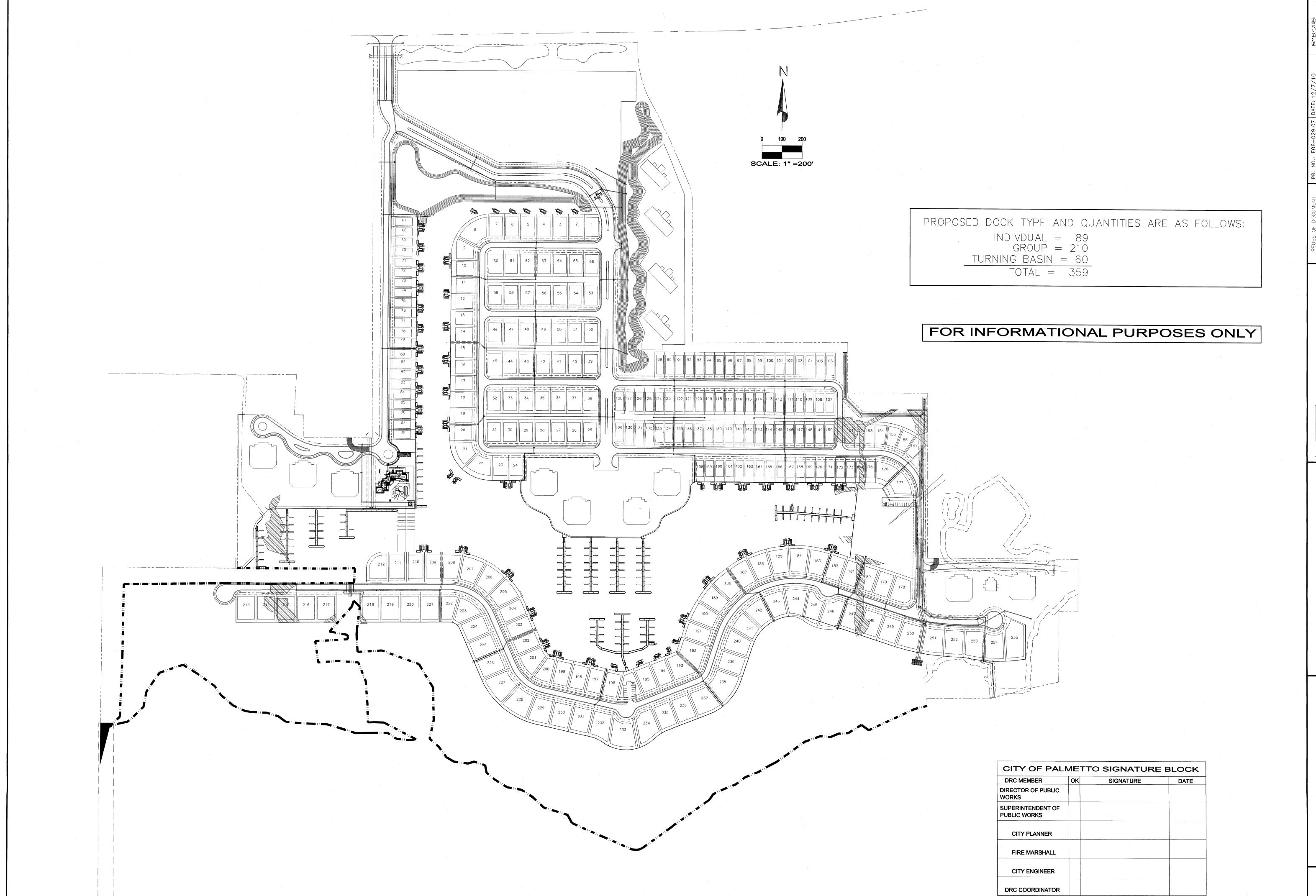
THE POR SERVICE (F.E. KEPF

VE ORID,

0

0

0



PR. NO.: E06-029.07 DATE: 12/7/10 RMB/E

L

OF

OF

OUT

DATE


REVISIONS

REVISED-BY:

THE IDEAS AND DESIGN INCORPORATED HEREON, AS AN INSTRUMENT OF PROFESSIONAL SERVICE, IS THE PROPERTY OF FLORIDA ENVIRONMENTAL SERVICES, INC. (F.E.E.S.) AND IS NOT TO BE REPRODUCED OR USED WITHOUTH AUTHORIZATION OF E.F.S.

LORIDA ENGINEERING
ND ENVIRONMENTAL SERVICES, INC.

ERTIFICATE OF AUTHORIZATION: EB 5804
4519 George Road Suite 130
Tampa, Florida 33634



SANCTUARY COVE

NCTUARY COVE

1 OF 1

# CITY OF PALMETTO ORDINANCE NO. 2010-18

AN ORDINANCE OF THE CITY COMMISSION OF THE CITY OF PALMETTO, FLORIDA, PROVIDING FOR FINDINGS OF FACT; AMENDING ORDINANCE NO. 08-972 TO APPROVE AN AMENDED GENERAL DEVELOPMENT PLAN FOR THE PROPERTIES DESCRIBED IN THE ATTACHED EXHIBIT "A", LOCATED IN THE PDMU (PLANNED DEVELOPMENT – MIXED-USE) ZONING DISTRICT; PROVIDING FOR REPEAL OF ORDINANCES IN CONFLICT; PROVIDING FOR SEVERABILITY; AND PROVIDING FOR AN EFFECTIVE DATE (GDP 2010-18 Sanctuary Cove (Bradenton), ASLI VI, LLLP, approx. 225.22 acres).

WHEREAS, Article VIII, Section 2 of the Florida Constitution provides that municipalities shall have governmental, corporate and proprietary powers to enable municipalities to conduct municipal government, perform municipal functions, and render municipal services; and,

WHEREAS, Chapter 166, Florida Statutes, the "Municipal Home Rule Powers Act," implements the applicable provisions of the Florida Constitution and authorizes municipalities to exercise any power for municipal purposes, except when expressly prohibited by law and to enact ordinances in furtherance thereof; and,

WHEREAS, the City Commission of the City of Palmetto has certain regulatory authority granted to it by the Florida Constitution, the Florida Statutes and the City Charter to regulate the use of land within its corporate boundaries; and,

WHEREAS, in 2008, the City Commission of the City of Palmetto approved a PDMU Zoning and General Development plan pursuant to Ordinance 08-972, subject to certain conditions ("Project"); and

WHEREAS, one of the conditions of such approval was to require compliance of the Project with the Attainable Housing Ordinance; and

WHEREAS, the City of Palmetto has received a request for approval of a proposed Amended General Development Plan for the Project to include the lands described in Exhibit A (approximately 225.22 acres) to eliminate the conditions of approval (i) to require the Project to be developed in compliance with the City's Attainable Housing Ordinance and (ii) to require construction of a boardwalk along the perimeter of the property fronting on the Manatee River that would be tied in with the proposed Manatee Riverwalk; and

WHEREAS, conditions have changed in this development and within the City such that the City Commission has determined that it is not necessary to 1) assure compliance of the project with the Attainable Housing Ordinance, and 2) require construction of a boardwalk along the perimeter of the property fronting the Manatee River that would be tied with the proposed Manatee Riverwalk; and

**WHEREAS,** as the project was originally approved in 2005 and it has undergone no major modifications since that approval, the project is considered vested pursuant to Section 17-55(b) of the Palmetto Code of Ordinances; and

WHEREAS, the City has determined that a public boardwalk is no longer required along waterfront of the project; and

WHEREAS, the Planning and Zoning Board of the City of Palmetto reviewed the proposed Amended General Development Plan, held a properly noticed public hearing on October 21, 2010, received public comment and testimony, and provided its recommendation to the City Commission of the City of Palmetto; and

**WHEREAS**, the City Commission of the City of Palmetto held a properly noticed public hearing on December 13, 2010, and received public comment and testimony at said hearing; and,

WHEREAS, the City Commission of the City of Palmetto finds that approval of the proposed Amended General Development Plan benefits the public health, safety, and welfare;

# NOW, THEREFORE, BE IT ORDAINED BY THE CITY COMMISSION OF THE CITY OF PALMETTO, FLORIDA, AS FOLLOWS:

#### Section 1. Findings of Fact.

- A. The above-referenced "WHEREAS" clauses are adopted herein as findings of fact.
- B. The Planning and Zoning Board, acting as the Local Planning Agency, has recommended approval with certain conditions of the proposed Amended General Development Plan, C. The proposed Amended General Development Plan, read together with the stipulations set forth below, is consistent with the City of Palmetto's Comprehensive Plan.
- D. The proposed Amended General Development Plan a copy of which is attached hereto and incorporated herein as **Exhibit B** is compatible with adjacent land uses and complies with all pertinent provisions of the City of Palmetto's Zoning Code, as conditioned by the City Commission.
- **Section 2.** Plan Approval. The proposed Amended General Development Plan is hereby approved with the following stipulations:
- 1. Construction drawings for the BOMA Parcel Addition and the Rogers Parcel Addition must be submitted and approved by the City.

- 2. An interface for Manatee County transit shall be established on the northernmost section of the property adjacent to US 301 and currently reserved for commercial/mixed use.
- 3. At time of construction plan approval, the Dock Plan must be approved consistent with the City of Palmetto Ordinance No. 07-946 (completed).
- 4. All infrastructure improvements must be complete and accepted by the City prior to issuance of any certificates of occupancy.
- 5. Any reference to the "Future City of Palmetto Boardwalk Pending Permitting Approval" on the site plan shall be considered deleted with the approval of this Ordinance.
- Section 3. Repeal of Ordinance. This Ordinance hereby repeals and replaces Ordinance 08-972 in its entirety.
- Section 4. Recognition of Vested Rights. The approval of this Ordinance shall not act to redate any prior approvals of the General Development Plan or Amended General Development Plan, and for all purposes, the approval date of the project is recognized as being September 10, 2005 (the date on which the City Commission adopted Ordinance Number 05-863 approving the first General Development Plan for the project).
- **Section 5. Severability.** If any section, sub-section, paragraph, sentence, clause or phrase in this Ordinance shall be held invalid by a court of competent jurisdiction, then such invalidity shall not affect the remaining portions hereof.
- **Section 6.** Effective Date. This Ordinance shall take effect as provided for by law and by City Charter, Section 14 upon execution by the Mayor, or if disapproval occurs, upon reconsideration by the City Commission and passing of the Ordinance by at least four (4) votes.

**PASSED AND DULY ADOPTED,** by the City Commission, in open session, with a quorum present and voting, this 13th day of December, 2010.

First Reading:

December 6, 2010

Publication:

December 3, 2010

Second Reading and

Public Hearing:

December 13, 2010

CITY OF PALMETTO, FLORIDA, BY AND THROUGH THE CITY COMMISSION OF THE CITY OF PALMETTO

By: Shule Grower BRYANT M

SHIRLEY GROOVER BRYANT, MAYOR

ATTEST:

James R. Freeman

City Clerk

By:

City Clerk/Deputy Clerk

G:\DOCUMENT\MPB\CITY OF PALMETTO 2008 -\Planning & Zoning\Sanctuary Cove\Sanctuary Cove Amended GDP Ordinance 2010-18 v3 - No boardwalk.docx

ORD 2010-18 Pg 10f3

### EXHIBIT A

LEGAL DESCRIPTION (MASTER LAYOUT WITH BOMA)
A PARCEL OF LAND LYING AND BEING IN SECTIONS 18 AND 19, TOWNSHIP 34 SOUTH, RANGE 18
EAST AND SECTIONS 13 AND 24, TOWNSHIP 34 SOUTH, RANGE 17 EAST, MANATEE COUNTY,
FLORIDA.

COMMENCE AT THE SOUTHWEST CORNER OF SAID SECTION 18; THENCE N.00°07'57"E. ALONG THE WEST LINE OF SAID SECTION 18, A DISTANCE OF 660.51 FEET FOR A POINT OF BEGINNING; THENCE CONTINUE N.00°07'57"E., ALONG SAID WEST LINE, A DISTANCE OF 1,947.52 FEET TO THE INTERSECTION OF SAID WEST LINE AND THE SOUTHERLY RIGHT OF WAY LINE OF U.S. HIGHWAY 301 (STATE ROAD 43); THENCE N.89°05'42"E., ALONG SAID SOUTHERLY RIGHT OF WAY LINE A DISTANCE OF 1,318.44 FEET; THENCE LEAVING SAID SOUTHERLY RIGHT OF WAY LINE 5.00°04'23"W., A DISTANCE OF 39.17 FEET TO A POINT OF CURVATURE OF A NON-TANGENTIAL CURVE, CONCAVE EAST, OF WHICH THE RADIUS POINT LIES 5.89°53'02"E., A RADIAL DISTANCE OF 530.00 FEET; THENCE SOUTHERLY ALONG THE ARC OF SAID CURVE THROUGH A CENTRAL ANGLE OF 28°46'55", A DISTANCE OF 266.24 FEET, SAID CURVE BEING SUBTENDED BY A CHORD THAT BEARS S.14° 16'30"E., A DISTANCE OF 263.45 FEET TO A POINT OF CURVATURE OF A NON-TANGENTIAL CURVE, CONCAVE SOUTHWEST, OF WHICH THE RADIUS POINT LIES 5.61°20'59"W., A RADIAL DISTANCE OF 3,486.07 FEET; THENCE SOUTHEASTERLY ALONG THE ARC OF SAID CURVE THROUGH A CENTRAL ANGLE OF 05°29'03", A DISTANCE OF 333.67 FEET, SAID CURVE BEING SUBTENDED BY A CHORD THAT BEARS S.25°54'30"E., A DISTANCE OF 333.54 FEET; THENCE S.23°08'56"E., A DISTANCE OF 93.27 FEET TO A POINT OF CURVATURE OF A NON-TANGENTIAL CURVE, CONCAVE WEST, OF WHICH THE RADIUS POINT LIES S.66°47'49"W., A RADIAL DISTANCE OF 375.00 FEET; THENCE SOUTHERLY ALONG THE ARC OF SAID CURVE THROUGH A CENTRAL ANGLE OF 17°02'30", A DISTANCE OF 111.54 FEET, SAID CURVE BEING SUBTENDED BY A CHORD THAT BEARS S.14° 40'56"E., A DISTANCE OF 111.13 FEET; THENCE 5.00°07'33"W., A DISTANCE OF 699.28 FEET; THENCE S.89°59'12"E., A DISTANCE OF 774.03 FEET; THENCE S.00°00'02"W., A DISTANCE OF 250.59 FEET; THENCE S.89°58'24"E., A DISTANCE OF 397.18 FEET; THENCE 5.00°00'48"W., A DISTANCE OF 823.94 FEET; THENCE 5.89°48'21"E., A DISTANCE OF 750.98 FEET; THENCE S.00°00'20"E., A DISTANCE OF 174.11 FEET; THENCE S.64°40'54"W., A DISTANCE OF 51.50 FEET; THENCE S.20°41'44"W., A DISTANCE OF 15.39 FEET; THENCE S.45°26'47"W., A DISTANCE OF 74.42 FEET; THENCE S.42°54'25"W., A DISTANCE OF 23.43 FEET; THENCE N.57°34'10"W., A DISTANCE OF 30.28 FEET; THENCE S.39°25'31"W., A DISTANCE OF 26.42 FEET; THENCE 5.38°35'12"W., A DISTANCE OF 46.53 FEET; THENCE 5.09°22'44"W., A DISTANCE OF 59.83 FEET; THENCE 5.73°11'37"W., A DISTANCE OF 15.36 FEET; THENCE S.23°44'01"W., A DISTANCE OF 27.70 FEET; THENCE S.04°56'33"E., A DISTANCE OF 21.82 FEET; THENCE S.09°55'38"W., A DISTANCE OF 67.46 FEET; THENCE S.10°36'23"E., A DISTANCE OF 50.64 FEET; THENCE S.13°05'16"W., A DISTANCE OF 42.35 FEET; THENCE S.06°13'46"E., A DISTANCE OF 45.71 FEET; THENCE S.14°07'02"W., A DISTANCE OF 9.35 FEET; THENCE S.75°06'20"W., A DISTANCE OF 106.37 FEET; THENCE N.87°31'59"W., A DISTANCE OF 56.81 FEET; THENCE S.08°12'26"E., A DISTANCE OF 12.61 FEET; THENCE S.69°11'23"W., A DISTANCE OF 33.50 FEET; THENCE N.89°09'48"W., A DISTANCE OF 14.38 FEET; THENCE N.07°03'18"W., A DISTANCE OF 20.27 FEET; THENCE N.00°54'02"W., A DISTANCE OF 22.90 FEET; THENCE N.11°42'49"W., A DISTANCE OF 40.93 FEET; THENCE S.59°22'45"W., A DISTANCE OF 9.17 FEET; THENCE N.22°16'10"W., A DISTANCE OF 32.06 FEET; THENCE S.65°13'43"E., A DISTANCE OF 20.86 FEET; THENCE N.01°51'14"E., A DISTANCE OF 35.86 FEET; THENCE N.00°25'50"E., A DISTANCE OF 15.97 FEET; THENCE S.72°52'59"W., A DISTANCE OF 20.90 FEET; THENCE N.65°24'33"W., A DISTANCE OF 31.29 FEET; THENCE N.82°57'58"W., A DISTANCE OF 33.56 FEET; THENCE N.59°55'53"W., A DISTANCE OF 31.39 FEET; THENCE N.44°07'49"W., A DISTANCE OF 20.49 FEET; THENCE S.84°50'14"W., A DISTANCE OF 78.46 FEET; THENCE S.65°19'50"W., A DISTANCE OF 39.34 FEET; THENCE S.26°48'57"W., A DISTANCE OF 37.82 FEET; THENCE N.87°04'28"W., A DISTANCE OF 23.12 FEET; THENCE S.10°44'12"E., A DISTANCE OF 27.64 FEET; THENCE S.44° 14'41"W., A DISTANCE OF 42.10 FEET; THENCE S.00° 00'48"W., A DISTANCE OF 122.28 FEET TO THE INTERSECTION WITH THE MEAN HIGH WATER LINE OF THE NORTHERLY SHORE OF THE MANATEE RIVER AS ESTABLISHED BY GEORGE F. YOUNG 05/15/03; THENCE

## ORD 2010-18 Pg 2 of 3

## EXHIBIT A

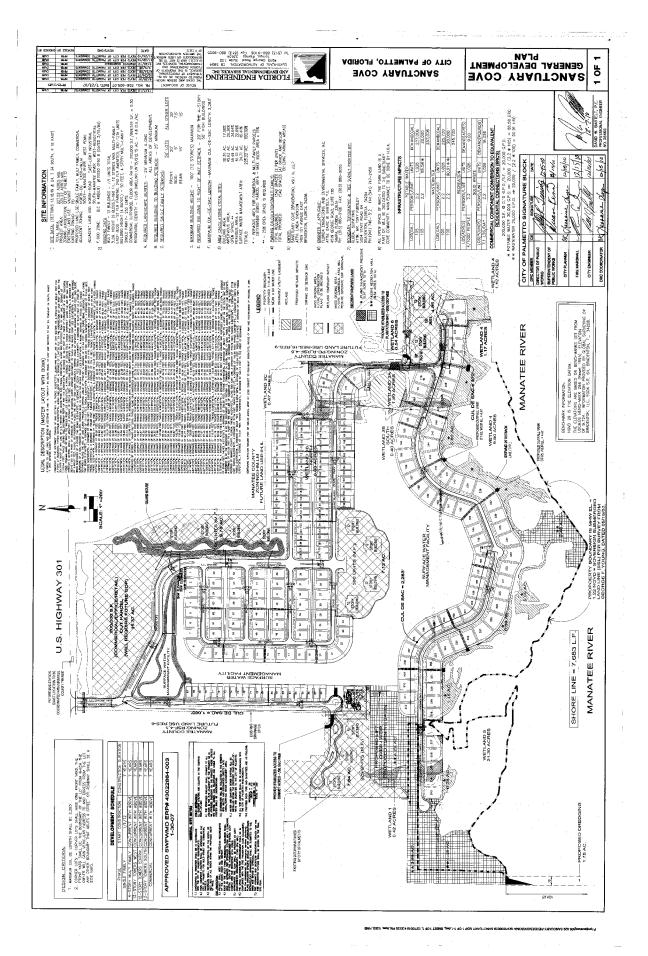
ALONG SAID NORTHERLY SHORE IN A WESTERLY DIRECTION THE FOLLOWING NINETY FIVE COURSES; THENCE S.75°54'29"W., A DISTANCE OF 64.70 FEET; THENCE S.59°28'26"W., A DISTANCE OF 32.35 FEET; THENCE S.75°46'39"W., A DISTANCE OF 59.11 FEET; THENCE S.42°31'58"W., A DISTANCE OF 72.97 FEET; THENCE S.75°47'56"W., A DISTANCE OF 45.72 FEET; THENCE S.77°50'37"W., A DISTANCE OF 48.76 FEET; THENCE N.55°08'56"W., A DISTANCE OF 45.67 FEET; THENCE S.58°01'06"W., A DISTANCE OF 76.81 FEET; THENCE S.86°05'35"W., A DISTANCE OF 49.04 FEET; THENCE S.66°35'11"W., A DISTANCE OF 43.26 FEET; THENCE N.85°05'52"W., A DISTANCE OF 50.60 FEET; THENCE S.70°05'53"W., A DISTANCE OF 81.61 FEET; THENCE S.53°41'01"W., A DISTANCE OF 53.79 FEET; THENCE S.54°25'33"W., A DISTANCE OF 56.20 FEET; THENCE S.54°58'42"W., A DISTANCE OF 65.48 FEET; THENCE S.62°25'55"W., A DISTANCE OF 42.55 FEET; THENCE S.58°37'17"W., A DISTANCE OF 57.71 FEET; THENCE S.68°35'50"W., A DISTANCE OF 70.71 FEET; THENCE S.53°19'19"W., A DISTANCE OF 60.82 FEET; THENCE S.67° 48'50"W., A DISTANCE OF 61.68 FEET; THENCE S.64° 42'39"W., A DISTANCE OF 61.56 FEET; THENCE 5.36°10'42"W., A DISTANCE OF 34.33 FEET; THENCE 5.54°21'47"W., A DISTANCE OF 232.40 FEET; THENCE S.54°09'35"W., A DISTANCE OF 179.97 FEET; THENCE 5.66°18'21"W., A DISTANCE OF 17.59 FEET; THENCE 5.85°02'55"W., A DISTANCE OF 14.20 FEET; THENCE N.85°05'52"W., A DISTANCE OF 19.58 FEET; THENCE N.66°41'21"W., A DISTANCE OF 147.08 FEET; THENCE N.66°26'07"W., A DISTANCE OF 182.11 FEET; THENCE N.28°25'21"W., A DISTANCE OF 46.26 FEET; THENCE N.72°40'49"W., A DISTANCE OF 66.73 FEET; THENCE N.73°29'51"W., A DISTANCE OF 56.18 FEET; THENCE N.46°40'21"W., A DISTANCE OF 75.26 FEET; THENCE N.58°27'25"W., A DISTANCE OF 67.39 FEET; THENCE N.80°24'56"W., A DISTANCE OF 71.73 FEET; THENCE N.58°14'35"W., A DISTANCE OF 70.96 FEET; THENCE N.50°34'03"W., A DISTANCE OF 55.34 FEET; THENCE N.10°58'04"W., A DISTANCE OF 38.12 FEET; THENCE N.72°07'55"W., A DISTANCE OF 57.93 FEET; THENCE S.73°06'53"W., A DISTANCE OF 31.89 FEET; THENCE N.82°30'25"W., A DISTANCE OF 70.78 FEET; THENCE N.59°58'50"W., A DISTANCE OF 42.15 FEET; THENCE N.36°52'12"W., A DISTANCE OF 63.87 FEET; THENCE N.47°45'55"W., A DISTANCE OF 62.35 FEET; THENCE N.12°24'46"E., A DISTANCE OF 94.47 FEET; THENCE N.01°09'40"W., A DISTANCE OF 162.78 FEET; THENCE N.31°01'12"W., A DISTANCE OF 136.34 FEET; THENCE N.69° 59'27"W., A DISTANCE OF 196.93 FEET; THENCE S.86° 25'13"W., A DISTANCE OF 120.63 FEET; THENCE N.03°30'54"W., A DISTANCE OF 87.57 FEET; THENCE N.04°33'31"E., A DISTANCE OF 28.59 FEET; THENCE N.07°07'06"E., A DISTANCE OF 32.68 FEET; THENCE S.89°51'26"W., A DISTANCE OF 99.54 FEET; THENCE S.41°41'41"W., A DISTANCE OF 62.03 FEET; THENCE S.79°33'41"E., A DISTANCE OF 91.77 FEET; THENCE S.01°34'02"E., A DISTANCE OF 21.71 FEET; THENCE S.86°38'17"W., A DISTANCE OF 161.96 FEET; THENCE S.07°53'56"E., A DISTANCE OF 107.59 FEET; THENCE N.85°35'15"E., A DISTANCE OF 95.07 FEET; THENCE S.86°14'58"E., A DISTANCE OF 104.83 FEET; THENCE S.21°38'48"E., A DISTANCE OF 100.95 FEET; THENCE 5.04°13'16"E., A DISTANCE OF 112.20 FEET; THENCE S.01°42'28"E., A DISTANCE OF 94.17 FEET; THENCE N.87°44'10"E., A DISTANCE OF 36.42 FEET; THENCE S.87°51'16"E., A DISTANCE OF 42.19 FEET; THENCE S.62°45'37"E., A DISTANCE OF 180.99 FEET; THENCE S.80°12'39"W., A DISTANCE OF 26.98 FEET; THENCE N.84° 56'31"W., A DISTANCE OF 70.95 FEET; THENCE N.56° 43'03"W., A DISTANCE OF 53.30 FEET; THENCE N.89°36'46"W., A DISTANCE OF 66.59 FEET; THENCE S.88°47'50"W., A DISTANCE OF 45.66 FEET; THENCE S.88°34'39"W., A DISTANCE OF 46.09 FEET; THENCE N.72°25'39"W., A DISTANCE OF 77.67 FEET; THENCE N.73°38'52"W., A DISTANCE OF 71.36 FEET; THENCE N.87°39'29"W., A DISTANCE OF 87.84 FEET; THENCE N.87°12'21"W., A DISTANCE OF 57.45 FEET; THENCE N.83°49'13"W., A DISTANCE OF 62.50 FEET; THENCE N.53°22'26"W., A DISTANCE OF 45.10 FEET; THENCE N.72°59'51"W., A DISTANCE OF 60.95 FEET; THENCE N.86°59'35"W., A DISTANCE OF 71.36 FEET; THENCE N.82°22'09"W., A DISTANCE OF 34.83 FEET; THENCE N.65°24'26"W., A DISTANCE OF 67.56 FEET; THENCE N.49°02'28"W., A DISTANCE OF 79.68 FEET; THENCE N.35°15'03"W., A DISTANCE OF 55.45 FEET; THENCE N.54°26'36"W., A DISTANCE OF 116.19 FEET; THENCE N.58°37'44"W., A DISTANCE OF 73.45 FEET; THENCE S.71°19'45"W., A DISTANCE OF 122.93 FEET; THENCE S.35°13'51"W., A DISTANCE OF 61.16 FEET; THENCE S.33°13'10"W., A DISTANCE OF 53.56 FEET; THENCE S.10°42'23"W., A DISTANCE OF 77.03 FEET; THENCE S.45°18'37"W., A DISTANCE OF 59.28 FEET; THENCE 5.48°36'21"W., A DISTANCE OF 49.60 FEET; THENCE 5.77°25'23"W., A DISTANCE OF 43.14 FEET; THENCE S.72°05'57"W., A DISTANCE OF 47.65 FEET; THENCE S.70°06'51"W., A DISTANCE OF

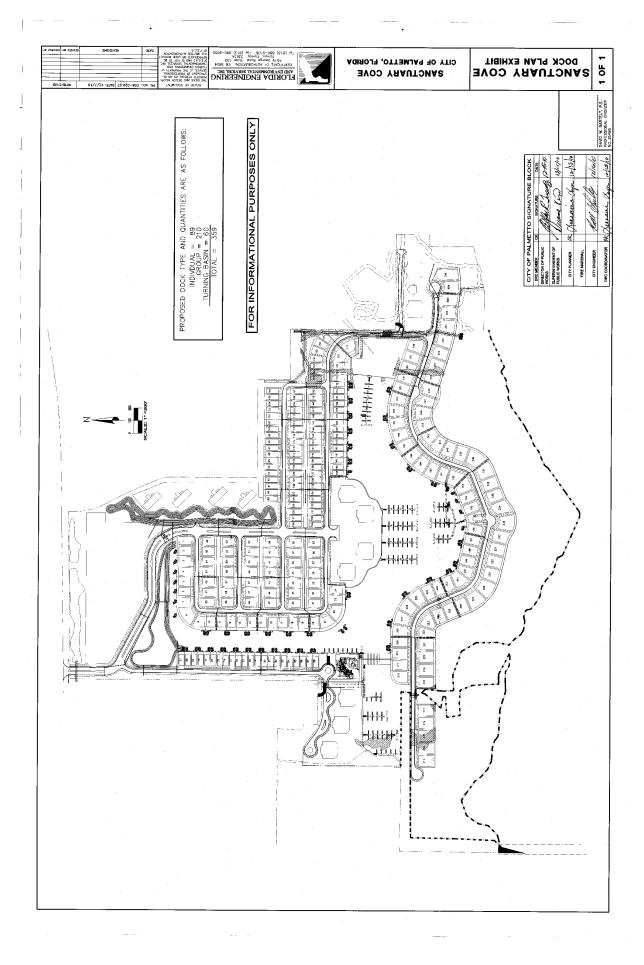
ORD 2010-18 Pg 3 of 3

EXHIBIT A

60.72 FEET; THENCE LEAVING SAID NORTHERLY SHORE, N.00°12'30"W., A DISTANCE OF 35.93 FEET; THENCE N.01°53'00"E., A DISTANCE OF 389.85 FEET; THENCE N.00°56'28"E., A DISTANCE OF 393.21 FEET TO A POINT ON THE SOUTH LINE OF THE SOUTHWEST ¼ OF THE SOUTHEAST ¼ OF THE SOUTHEAST ¼ OF SECTION 13, TOWNSHIP 34 SOUTH, RANGE 17 EAST; THENCE ALONG `SAID SOUTH LINE S.89°22'20"E., A DISTANCE OF 670.55 FEET TO A POINT ON THE EAST LINE OF HAMMOCKS AT RIVIERA DUNES AS RECORDED IN PLAT BOOK 44, PAGE 20, OF THE PUBLIC RECORDS OF MANATEE COUNTY, FLORIDA; THENCE N.00°01'00"E., ALONG SAID EAST LINE, A DISTANCE OF 770.72 FEET; THENCE S.89°23'56"E., A DISTANCE OF 27.28 FEET; THENCE N.04°09'41"E., A DISTANCE OF 97.59 FEET; THENCE N.05°43'21"E., A DISTANCE OF 102.58 FEET; THENCE S.89°26'12"E., A DISTANCE OF 248.15 FEET; THENCE S.03°56'05"W., A DISTANCE OF 99.93 FEET; THENCE S.02°41'46"W., A DISTANCE OF 100.04 FEET; THENCE S.89°23'45"E., A DISTANCE OF 48.42 FEET; THENCE S.00°07'29"W., A DISTANCE OF 112.01 FEET; THENCE S.89°35'52"E., A DISTANCE OF 342.13 FEET TO THE POINT OF BEGINNING.

CONTAINING 9,810,736 SQUARE FEET OR 225.22 ACRES, MORE OR LESS.
SUBJECT TO PERTINENT EASEMENTS, RIGHTS OF WAY AND RESTRICTIONS OF RECORD, IF ANY.





#### **BRADENTON HERALD**

WWW.BRADENTON.COM P.O. Box 921 Bradenton, FL 34206-0921 102 Manatee Avenue West Bradenton, FL 34205-8894 Ph: 941-745-7066 Fax: 941-708-7758

> Bradenton Herald Published Daily Bradenton, Manatee County, Florida

#### STATE OF FLORIDA COUNTY OF MANATEE

Before the undersigned authority personally appeared Danica Sherrill, who, on oath, says that she is a Legal Advertising Representative of the Bradenton Herald, a daily newspaper published at Bradenton in Manatee County, Florida; that the attached copy of the advertisement, LEGAL NOTICE OF PUBLIC HEARING as published in said newspaper in the issue 12/03/2010.

Affiant further says that the said publication is a newspaper published at Bradenton, in said Manatee County, Florida, and that the said newspaper has heretofore been continuously published in said Manatee County, Florida, each day and has been entered as second-class mail matter at the post office in Bradenton, in said Manatee County, Florida, for a period of 1 year next preceding the first publication of the attached copy of advertisement; and affiant further says that she has neither paid nor promised any person, firm or corporation any discount, rebate, commission or refund for the purpose of securing this advertisement for publication in the said newspaper.

(Signature of Affiant)

Sworn to and subscribed before me this

Day of <u>Dec</u>, 2010

FLORENCE KONESKO
Notary Public - State of Florida
My Comm. Expires Sep 20, 2013
Commission # DD 926599

SEAL & Notary Public

Personally Known OR Produced Identification

Type of Identification Produced\_

# BRADENTON HERALD GLISSIED JURING

Order:	132000754	Pubs:	1,9	Rate:	LE
Phone:	9417234570	Class:	4995	Charges:	\$ 0.00
Account:	4089	Start Date:	12/03/2010	List Price:	\$ 184.45
Name:	CITY,	Stop Date:	12/03/2010	Payments:	\$ 0.00
Firm:	CITY PALMETTO	Insertions:	2	Balance:	\$ 184.45

#### **CITY OF PALMETTO**

NOTICE OF PUBLIC HEARING

The City of Palmetto proposes to adopt the following ordinance:

#### **ORDINANCE NO. 2010-18**

AN ORDINANCE OF THE CITY COMMISSION OF THE CITY OF PALMETTO, FLORIDA, PROVIDING FOR FINDINGS OF FACT; AMENDING ORDINANCE NO. 08-972 TO APPROVE AN AMENDED GENERAL DEVELOPMENT PLAN FOR THE PROPERTIES DESCRIBED IN THE ATTACHED EXHIBIT "A", LOCATED IN THE PDMU (PLANNED DEVELOPMENT - MIXED-USE) ZONING DISTRICT; PROVIDING FOR REPEAL OF ORDINANCES IN CONFLICT; PROVIDING FOR SEVERABILITY; AND PROVIDING FOR AN EFFECTIVE DATE (DDP 05-03 Rev II (2010) Sanctuary Development Partners East, L.L.C./Sanctuary Development Partners East, L.L.C./Sanctuary Development Partners East, L.L.C./Sanctuary Development Partners, LLC./ Manatee Island Partners, LLC., approx. 225.22 acres).

The City Commission will hold a public hearing December 13, 2010 at 6:15 PM, or as soon thereafter as the issue may be heard, at City Hall, 516 8th Ave. W., Palmetto, FL, to consider the ordinance. The Public Hearing may be continued until final action is taken. All interested persons are invited to appear and be heard. Written comments filed at City Hall will be heard and considered.

If any person desires to appeal any decision of the City Commission or any other Board of the City, that person will need to ensure that a verbatim record of the proceedings is made, which record includes the testimony and evidence upon which the appeal is to be based (F.S. 286.0105).

The City of Palmetto does not discriminate on the basis of race, color, national origin, sex, religion, age, marital status or handicapped status in employment or in the provision of services.

Handicapped individuals may receive special accommodation in services on 48 hours' notice (Fla. Stat. 286.26). Anyone requiring reasonable accommodation for this meeting, as provided for in the American with Disabilities Act, should contact the City Clerk at 941-723-4570, FAX 941-723-4576 or email:

jfreeman@palmettofl.org or dponder@palmettofl.org.

Jim Freeman, City Clerk 12/03/2010